## **CONSULTATION TO DATE**

June 2020

July 2020

October 2020

January 2021

March 2021

18 March 2021

26 March 2021 June 2021 October 2021

May 2022

September 2022

Cabinet Approval & Stakeholders Consultation

Stakeholders Consultation

Pre-implementation Surveys

Leaflet 1 delivery to residents

Leaflet 2 delivery to residents

LTN installed in Atherton area on an experimental basis

Leaflet 3 delivery to residents

Post Implementation Surveys

Survey Analysis Deadline for current Deadline for decision on whether or not survev to make the scheme permanent

### CONSULTATION AND INTERACTIVE MAP SUMMARY FINDINGS

You shared your ideas on the Low Traffic Neighbourhood.

You said:

"Great scheme. Much better for cyclists and pedestrians. (...) The more cycling and walking the better. Appreciate the improvement to air quality and reduction of noise."

"The eastern end of Keogh Road (...) is very narrow with parking either side."

"We cyclists need a safe crossing over Water Lane between Louise Road and Manbey Grove please."

"I think one major improvement could be to add some planters, or other street improvement in this space which would make it much more attractive"



## We propose:

"We will continue monitoring the effects of the scheme and take this into account in the decision whether to make the scheme permanent"



六

"Collision risk survey was carried out at this location. No issues were identified, but this will continue to be monitored"



"We will investigate the best location to place a safe crossing"



"We will increase green infrastructure across the area, particularly where it may contribute to further speed reduction"



Over 1,661 properties in the Atherton area received leaflets informing residents about the LTN



64% respondents identify themselves as living in the area



88 comments on the online interactive map

### **RECOMMENDATIONS**

Based on feedback and data analysis, we will investigate...



Improving footways to reduce motor vehicle turning speeds and reinforce pedestrian priority at side road junctions



Providing a safe crossing for walking and cycling across Water Lane to connect Louise Road and Manbey Grove



The possibility to move Earlham Grove modal filter closer to Sprowston Road to avoid large vehicles using residential



Increasing green infrastructure across the area, particularly where it can contribute to speed reduction



Further parking restrictions to avoid illegal parking along Sprowston Road and Earlham Grove



accessibility accross the area (dropped Creating a safer environment on Earlham

Assessing and improving wheeled



Introducing a 20mph speed limit including boundary roads and adjacent residential streets.

Grove, outside the school, particularly

during school drop-off and pick-up

#### **NEXT STEPS**

Please continue sharing your views by visiting: <a href="mailto:newhamco-create.co.uk/en/">newhamco-create.co.uk/en/</a> projects/ltn4



The deadline for feedback is 16 May 2022.

We will need to make a decision whether the LTN should become permanent or removed by September 2022. If the LTN is made permanent, further measures will be considered to minimise the impact of any possible displaced traffic and improve conditions for walking and cycling.

Find more information on the scheme on: <a href="https://www.newham.gov.uk/">www.newham.gov.uk/</a> <u>liveableNeighbourhoods</u>

## **CONTACT US**

If you require information in another format or have any further questions, phone, email or write to us at: 020 8430 2000 liveableneighbouhoods@newham.gov.uk

Environment & Sustainable Transport (LTNs) Newham Dockside 1000 Dockside Road London E16 2QU

# **WE ARE CREATING SUSTAINABLE NEIGHBOURHOODS.**



## LOW TRAFFIC NEIGHBOURHOOD AREA 4 | ATHERTON

This booklet highlights the results of the consultation, surveys and data analysis for the experimental Low Traffic Neighbourhood Area 4 'Atherton', and the next steps.

The aim of the Atherton Low Traffic Neighbourhood (LTN) is to create an environment that is safer, healthier and more inviting for walking, cycling and enjoying streets, and to help people be active for as many local journeys as possible.

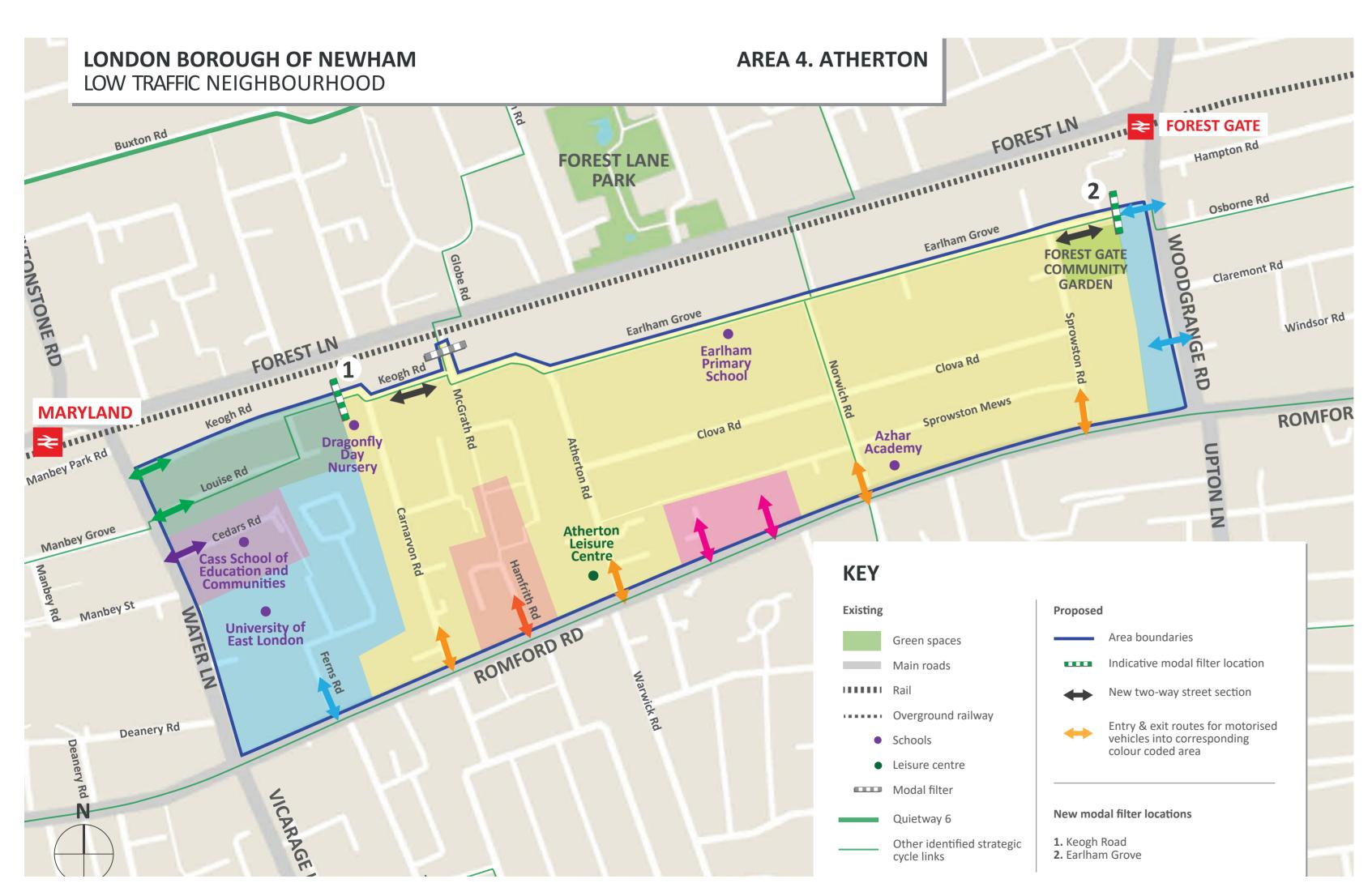
The LTN scheme was introduced on 18th

March 2021 on an experimental basis. The first six months were part of the statutory consultation, where residents could formally comment on the changes.

Your opinion matters and consultation comments are being reviewed alongside traffic data in order to help identify how we can improve the area further.

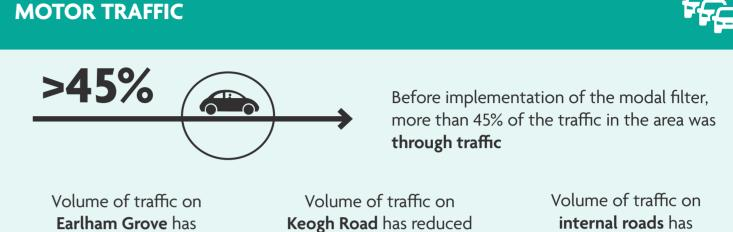
> People at the Heart of Everything We Do


# **EXPERIMENTAL SCHEME IN PLACE**



# **DATA COLLECTION TO DATE**







internal roads has reduced by 45%



Volume of traffic on **boundary roads** has decreased by 2%

-2%

Speed on Keogh Road has **reduced** by 38%

## **ACTIVE TRAVEL**



30 times

more people cycling

on Keogh Road

+5% more people walking on Earlham Grove



+10% more people walking on Keogh Road

Double the amount of people cycling on Earlham Grove









-24% less cyclists using footways on Earlham Grove

