

# WE ARE PLAISTOW.

# WE ARE NEWHAM

Community Assembly 2022-23 (Wild Green E13)

Plaistow Community Neighbourhood Resident Engagement & Participation May 2023



www.newham.gov.uk

## INTRODUCTION

## WARDS

Plaistow Community Neighbourhood is made up of the following wards:

Plaistow North Plaistow South Plaistow West & Canning Town East

## **ABOUT THE AREA**

Geographically located within the heart of Newham, Plaistow is mainly used as a transit link from Stratford to Royal Docks. It is one of the most dynamic centres in London for attracting new businesses and investment, despite being on the north-eastern fringes of the city.



Newham University Hospital, New Vic College, Lister and Cumberland secondary schools all provide employment opportunities which attract people from outside of the neighbourhood.

## TRANSPORT

One of the area's best assets is its transport links. It takes 25 minutes to central London on the District or Hammersmith and City lines, and both Stratford and West Ham stations are nearby for the Jubilee and Central lines.

## COMMUNITY FACILITIES

Key community facilities in Plaistow are Plaistow Library, Plaistow Community Centre, Jeyes Community Centre, Newham African Caribbean Centre, E13 Mix, Wild Green E13, Greenway Orchard and Newham Leisure Centre.

## **RESIDENT VIEWS**



#### Hina Shah

I have been living in Plaistow for 33 years – it is a nice community with friendly people who are very helpful.

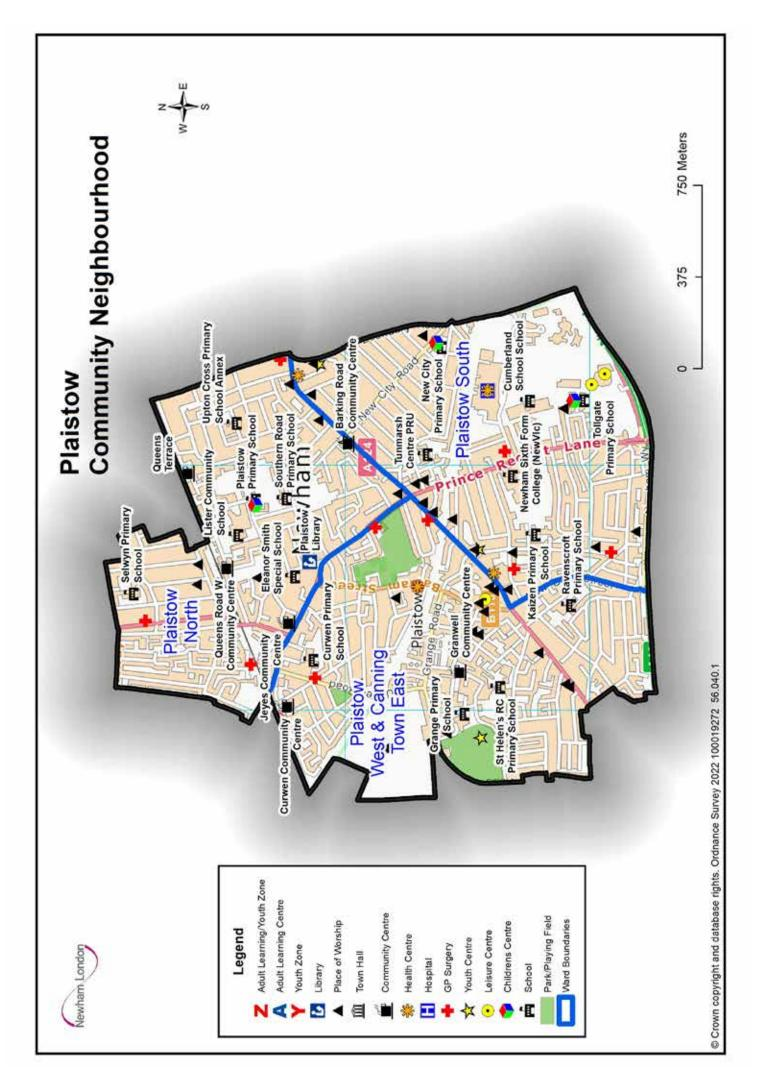
I consider it to be a very safe neighbourhood. Plaistow Park is great for both children and adults, a place I go as part of a walking group. I have had many good experiences living here.



#### Ludmila Alexandra

I have recently moved into the area and I was amazed by all the wonderful events and activities that the neighbourhood team provides.

I feel like I belong here – the library is like my second home. I like to get involved with things to improve Plaistow, such as the community consultation events, the summer reading challenge and how to use the computers.



## PLAISTOW NORTH

## **CENSUS DATA 2021**

Every ten years since 1801, the UK has set aside one day for the census - a count of all the people and households. It is the most complete source of information about the population that we have. The latest census was held on Sunday 21 March 2021. A host of questions are asked in the census which includes age, ethnicity, religion, general health, level of qualification, and economic activity. Some results from the 2021 census are set out for wards in Plaistow.



### POPULATION: 18,290 (5.2% of Newham's population)

AGE								
4 and under	1,354	7.4%	20-24	1,313	7.2%	65-74	976	5.3%
5-9	1,296	7.1%	25-34	3,297	18%	75-84	448	2.4%
10-15	1,532	8.4%	35-49	4,286	23.4%	85 and over	173	0.9%
16-19	968	5.3%	50-64	2,647	14.5%	100 and over	2	0%

### **ETHNICITY**

The Census 2021 gave residents the choice to identify themselves through one of 19 available response options, which included categories with write-in response options. For Newham, there were over 200 additional ethnic identifications as a result.

Black, Black British,

Asian, Asian British o Welsh		47.8%
Bangladeshi	3,941	21.5%
Chinese	238	1.3%
Indian	1,753	9.6%
Pakistani	1,849	10.1%
Other	970	5.3%

Black Welsh, Caribbea or African	an 3,594	19.6%
African	2,308	12.6%
Caribbean	836	4.6%
Other	450	2.5%
mixed of multiple et	IIIIC	
Mixed or Multiple eth groups	715	3.9%
		<b>3.9%</b> 0.6%
groups	715 118	
groups White and Asian	715 118	0.6%
<b>groups</b> White and Asian White and Black African	715 118	0.6%

White	4,381	23.9%
English, Welsh, Scottish,	, Northe	ern
Irish or British	2,031	11.1%
Irish	91	0.5%
Gypsy or Irish Traveller	12	0.1%
Roma	69	0.4%
Other	2,178	11.9%
Other	853	4.7%
Arab	140	0.8%
Other	713	3.9%

Very bad

238

1.3%

Bad

721

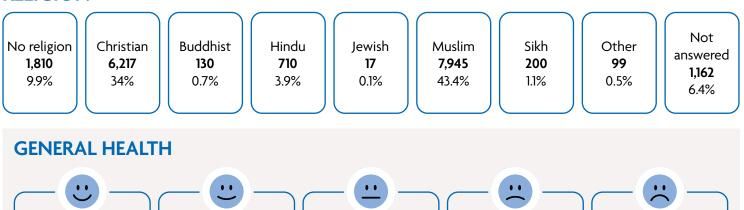
3.9%

### RELIGION

Very good

9.188

50.2%



Fair

2.173

11.9%

Good

5.970

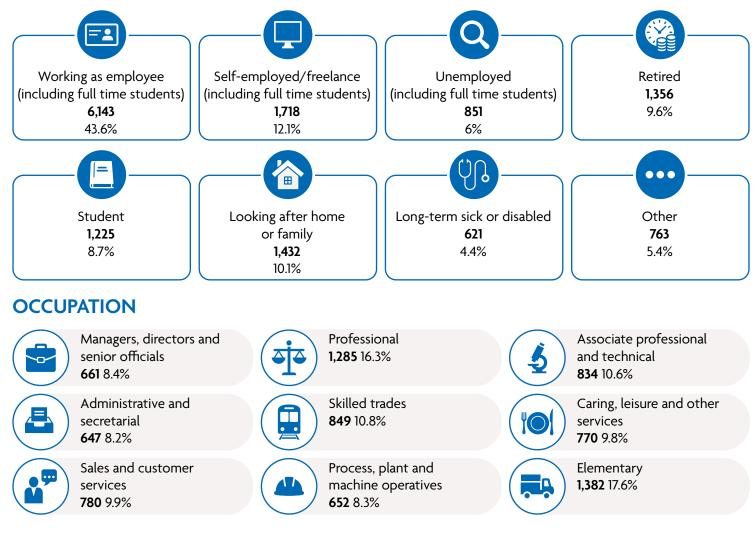
32.6%

## PLAISTOW NORTH

### QUALIFICATION

QUALIFICATION	NUMBER	%
No qualifications	3,332	23.6%
Level 1 - 1 to 4 GCSEs grade A* to C , Any GCSEs at other grades, O levels or CSEs (any grades), 1 AS level, NVQ level 1, Foundation GNVQ, Basic or Essential Skills	1.397	9.9%
Level 2 - 5 or more GCSEs (A* to C or 9 to 4), O levels (passes), CSEs (grade 1), School Certification, 1 A level, 2 to 3 AS levels, VCEs, Intermediate or Higher Diploma, Welsh Baccalaureate, Intermediate Diploma, NVQ level 2, Intermediate GNVQ, City and Guilds Craft, BTEC First or General Diploma, RSA Diploma	1,529	10.8%
Apprenticeship	466	3.3%
Level 3 - 2 or more A levels or VCEs, 4 or more AS levels, Higher School Certificate, Progression or Advanced Diploma, Welsh Baccalaureate Advance Diploma, NVQ level 3; Advanced GNVQ, City and Guilds Advanced Craft, ONC, OND, BTEC National, RSA Advanced Diploma	1,855	13.2%
Level 4 - degree (BA, BSc), higher degree (MA, PhD, PGCE), NVQ level 4 to 5, HNC, HND, RSA Higher Diploma, BTEC Higher level, professional qualifications (for example, teaching)	4,978	35.3%
Other: vocational or work-related qualifications, other qualifications achieved in England or Wales, qualifications achieved outside England or Wales (equivalent not stated or unknown)	549	3.9%





## PLAISTOW SOUTH

## **CENSUS DATA 2021**

Every ten years since 1801, the UK has set aside one day for the census - a count of all the people and households. It is the most complete source of information about the population that we have. The latest census was held on Sunday 21 March 2021. A host of questions are asked in the census which includes age, ethnicity, religion, general health, level of qualification, and economic activity. Some results from the 2021 census are set out for wards in Plaistow.



## POPULATION: 13,173 (3.8% of Newham's population)

4 and under	824	6.3%	20-24	909	6.9%	65-74	653	5%
5-9	962	7.3%	25-34	2,177	16.5%	75-84	281	2.1%
10-15	1,255	9.5%	35-49	3,199	24.3%	85 and over	68	0.5%
16-19	696	5.3%	50-64	2,142	16.3%	100 and over	0	0%

### **ETHNICITY**

AGF

The Census 2021 gave residents the choice to identify themselves through one of 19 available response options, which included categories with write-in response options. For Newham, there were over 200 additional ethnic identifications as a result.


Black, Black British,


Asian, Asian British o Welsh		35.2%
Bangladeshi	2,126	16.1%
Chinese	144	1.1%
Indian	583	4.4%
Pakistani	930	7.1%
Other	854	6.5%

Black Welsh, Caribbea or African	an 2,556	19.4%
African	1,731	13.1%
Caribbean	585	4.4%
Other	240	1.8%
Mixed or Multiple eth	nic	
Mixed or Multiple eth	nnic	
Mixed or Multiple eth groups	nnic 613	4.7%
· · · · · ·		<b>4.7%</b> 0.8%
groups	613 111	
groups White and Asian	613 111	0.8%
groups White and Asian White and Black African	613 111	0.8%

White	4,592	34.9%
English, Welsh, Scottish,	, Northe	ern
Irish or British	2,331	17.7%
Irish	61	0.5%
Gypsy or Irish Traveller	14	0.1%
Roma	98	0.7%
Other	2,088	15.8%
Other	778	5.9%
Arab	118	0.9%
Other	660	5%

### RELIGION





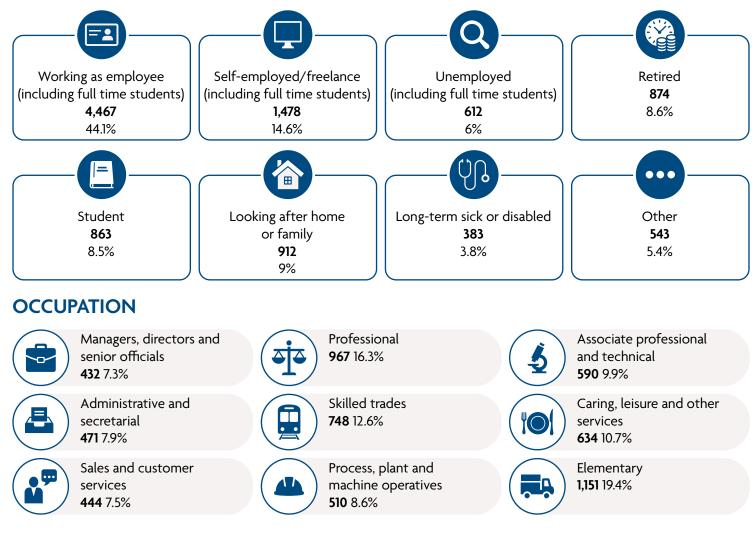
6 PLAISTOW COMMUNITY NEIGHBOURHOOD

## PLAISTOW SOUTH

### QUALIFICATION

QUALIFICATION	NUMBER	%
No qualifications	2,416	23.8%
Level 1 - 1 to 4 GCSEs grade A* to C , Any GCSEs at other grades, O levels or CSEs (any grades), 1 AS level, NVQ level 1, Foundation GNVQ, Basic or Essential Skills	984	9.7%
Level 2 - 5 or more GCSEs (A* to C or 9 to 4), O levels (passes), CSEs (grade 1), School Certification, 1 A level, 2 to 3 AS levels, VCEs, Intermediate or Higher Diploma, Welsh Baccalaureate, Intermediate Diploma, NVQ level 2, Intermediate GNVQ, City and Guilds Craft, BTEC First or General Diploma, RSA Diploma	1,094	10.8%
Apprenticeship	401	4%
Level 3 - 2 or more A levels or VCEs, 4 or more AS levels, Higher School Certificate, Progression or Advanced Diploma, Welsh Baccalaureate Advance Diploma, NVQ level 3; Advanced GNVQ, City and Guilds Advanced Craft, ONC, OND, BTEC National, RSA Advanced Diploma	1,288	12.7%
Level 4 - degree (BA, BSc), higher degree (MA, PhD, PGCE), NVQ level 4 to 5, HNC, HND, RSA Higher Diploma, BTEC Higher level, professional qualifications (for example, teaching)	3,562	35.2%
Other: vocational or work-related qualifications, other qualifications achieved in England or Wales, qualifications achieved outside England or Wales (equivalent not stated or unknown)	387	3.8%





## **PLAISTOW WEST & CANNING TOWN**

## **CENSUS DATA 2021**

Every ten years since 1801, the UK has set aside one day for the census - a count of all the people and households. It is the most complete source of information about the population that we have. The latest census was held on Sunday 21 March 2021. A host of questions are asked in the census which includes age, ethnicity, religion, general health, level of qualification, and economic activity. Some results from the 2021 census are set out for wards in Plaistow.



## POPULATION: 16,696 (4.8% of Newham's population)

#### AGE

4 and under	1,102	6.6%	20-24	1,278	7.7%	65-74	789	4.7%
5-9	1,151	6.9%	25-34	2,966	17.8%	75-84	362	2.2%
10-15	1,315	7.9%	35-49	3,930	23.5%	85 and over	151	0.9%
16-19	900	5.4%	50-64	2,750	16.5%	100 and over	1	0%

### **ETHNICITY**

The Census 2021 gave residents the choice to identify themselves through one of 19 available response options, which included categories with write-in response options. For Newham, there were over 200 additional ethnic identifications as a result.

Black, Black British,

Asian, Asian British Welsh		28.4%
Bangladeshi	2,375	14.2%
Chinese	267	1.6%
Indian	506	3%
Pakistani	872	5.2%
Other	727	4.4%

Black Welsh, Caribbea or African		21.8%
African	2,506	15%
Caribbean	758	4.5%
Other	373	2.2%
Mixed or Multiple eth groups	nic 970	5.8%
•	970	5.8%
White and Asian	128	0.8%
White and Black African	228	1.4%
White and Black		
Caribbean	290	1.7%
Other	324	1.9%

White	6,368	38.1%
English, Welsh, Scottish	, Northe	ern
Irish or British	3,357	20.1%
Irish	93	0.6%
Gypsy or Irish Traveller	7	0%
Roma	107	0.6%
Other	2,804	16.8%
	071	= 00/
Other	971	5.8%
Arab	234	1.4%
Other	737	4.4%

Very bad

256

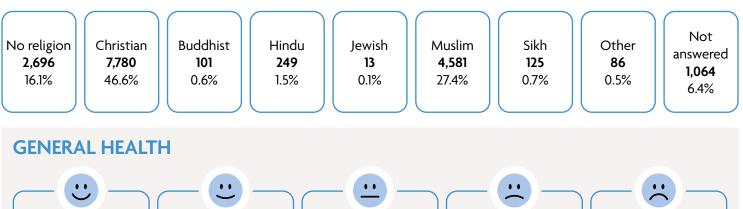
1.5%

### RELIGION

Very good

8.354

50%



Fair

1.880

11.3%

Bad

649

3.9%

Good

5.557

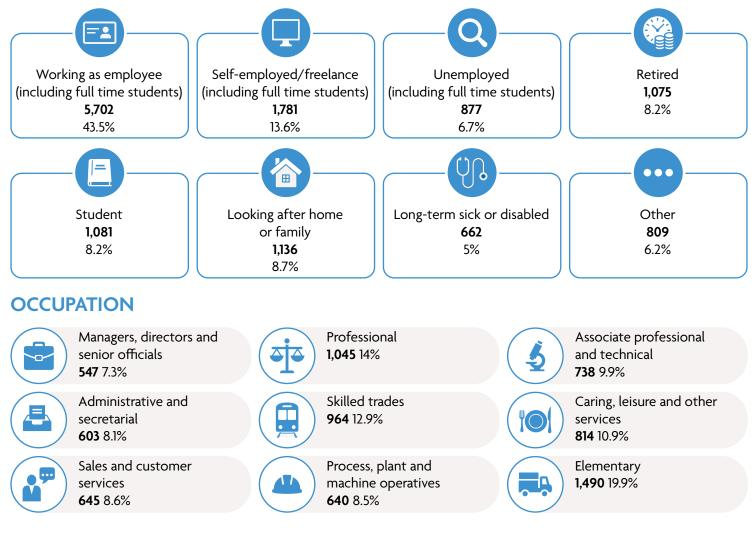
33.3%

## **PLAISTOW WEST & CANNING TOWN**

### QUALIFICATION

QUALIFICATION	NUMBER	%
No qualifications		24%
evel 1 - 1 to 4 GCSEs grade A* to C , Any GCSEs at other grades, O levels or CSEs (any grades), 1 AS evel, NVQ level 1, Foundation GNVQ, Basic or Essential Skills		10.3%
Level 2 - 5 or more GCSEs (A* to C or 9 to 4), O levels (passes), CSEs (grade 1), School Certification, 1 A level, 2 to 3 AS levels, VCEs, Intermediate or Higher Diploma, Welsh Baccalaureate, Intermediate Diploma, NVQ level 2, Intermediate GNVQ, City and Guilds Craft, BTEC First or General Diploma, RSA Diploma		10.7%
Apprenticeship	571	4.3%
Level 3 - 2 or more A levels or VCEs, 4 or more AS levels, Higher School Certificate, Progression or Advanced Diploma, Welsh Baccalaureate Advance Diploma, NVQ level 3; Advanced GNVQ, City and Guilds Advanced Craft, ONC, OND, BTEC National, RSA Advanced Diploma		13%
Level 4 - degree (BA, BSc), higher degree (MA, PhD, PGCE), NVQ level 4 to 5, HNC, HND, RSA Higher Diploma, BTEC Higher level, professional qualifications (for example, teaching)	4,450	33.9%
Other: vocational or work-related qualifications, other qualifications achieved in England or Wales, qualifications achieved outside England or Wales (equivalent not stated or unknown)	481	3.7%





## **OUR PARTNERS**

We work closely with partners including voluntary, community and faith sector (VCFS) to connect with the local community. Partners deliver vital services such as food banks, befriending services, and advice. We collaborate on joint initiatives, activities and events to enhance community cohesion and improve the lives of local residents. Some partners have been successful in applying for People Powered Places (formerly Community Assemblies) funding and are pivotal in delivering these projects.

#### Some key partners that we work with include:

#### Rights Equality in Newham (REIN)

Works in partnership with many community initiatives e.g. Shape Newham, Barbers Alleyway, youth provision in libraries and the summer youth holiday activities and food programme (HAF) programme.



#### Plaistow Residents Group

A volunteer resident group that offers support to young people, crime prevention and community initiatives.

#### Urban Wilderness Regeneration (Plaistow Eco Hub)

Residents group that runs a community garden and has applied for funding to develop a sustainable community green space.



#### Newham African Caribbean Community Centre

Manages one of Newham's community centres. It has a long-standing relationship with the neighbourhood team. In partnership, they develop community cohesion through safety panels, health initiatives, and community outreach.

**Plaistow South Big** 

Third sector partner that

has been involved with the

Plaistow Festival. Newham

Unlocked, Glen Road Hospital Project and the

Greenway Orchard.

Local

#### Newham Muslim Forum

Represents Newham's Muslim community and is fully engaged in the Community Assembly programme.

#### Indian Care Community Association of Newham

Community organisation that supports older residents from the Hindu community. It runs community projects, such as walking groups, focus groups and health initiatives. The group regularly performs at community festivals and events.



#### London Ghana Seventh Day Adventist Church

Runs a food bank and supports the neighbourhood with litter picking and youth engagement.

#### UKIM Masjid Ibrahim & Islamic Centre

Assists with community youth projects and community assembly projects.





#### **True Ambassadors**

A charity that provides a wide range of support services such as legal advice, housing advice, and family disputes. Also provides health activities and advice.

## **NEIGHBOURHOOD INITIATIVES**



#### **Mr Blue Sky**

A new decorative feature has been added to the councilowned shopping parade on Plaistow High Street. The theme of this installation is clouds, which was chosen by the resident design committee to pay homage to historical resident, Luke Howard, who is credited with naming the different types of clouds. In addition, repairs, maintenance and creative additions have been made to the adjoining car park to brighten up the space and provide increased surveillance.



**Place of Play – Plaistow Park** 

A mural has been designed and painted with young people from Lister School and REIN youth club.

#### **Plaistow Hub Regeneration Programme**

This project is a £62m mixed-use residential-led scheme in Plaistow. The hub will create a new local centre near Plaistow underground station, as well as two separate residential buildings, a new library, neighbourhood centre, supermarket, gym, and café. It will also create a new piazza and improve the streetscape by linking Plaistow station (a listed building) to the new development and surrounding area. This project is due to be completed in 2024.



#### A Place for Reflection and Community

The council has designed a Place of Reflection in Plaistow Park in memory of residents who lost their lives from COVID-19, and in honour of frontline staff who supported Newham's most vulnerable residents throughout the pandemic. It has carefully been designed as a space to encourage reflection, mental wellbeing, unity, and social interaction. It will be fully inclusive, accessible, and designed for people of all faiths and cultures.

## **NEWHAM RESIDENTS SURVEY 2023**

We will run a new survey that will provide measurement for our eight priorities as part of our Building a Fairer Newham Corporate Plan. The plan will inform how we deliver our key priorities for the next four years.

The Newham Residents Survey 2023 will provide robust measurement of the outcomes relevant to a survey methodology. It will help us to demonstrate and measure the impact of our Corporate Plan. Alongside this, the results from the survey will allow us to understand residents' attitudes and needs, and their satisfaction with the Council and services we deliver. The survey will question a representative sample of residents at a Newham level. We expect at least 1,500 Newham residents to be surveyed across our eight Community Neighbourhood Areas with one of the areas split into two, making a total of nine geographic areas to consider for sampling. The survey will run from May to August and the results will be published later in the year.

## **PEOPLE POWERED PLACES**

## **COMMUNITY ASSEMBLIES ARE NOW**



People Powered Places is London Borough of Newham's flagship programme of participatory budgeting.

Previously named Community Assemblies, the programme has become one of the largest participatory budgeting initiatives in the UK since its launch in 2018. It has delivered lasting transformation funding more than 200 projects that have had real impact on the borough, including by improving engagement between the Council and residents.

People Powered Places 2023-25, will be a two-year cycle with another £1.6 million of Neighbourhood Community Infrastructure Levy (CIL) funding allocated across Newham. Each neighbourhood will be allocated £200,000 for the two years.

People Powered Places is part of the Council's commitment to build a "People powered Newham and widening participation" and is fundamental to delivery of the London Borough of Newham's four-year Corporate plan 'Building a Fairer Newham'.



### **KEY DATES TO LOOK OUT FOR**

May 2023	Residents decide on local priorities.
Iviay 2023	Residents decide official priorities.
June - July 2023	Residents discuss solutions to improve their area.
June - August 2023	Residents and local organisations come up with a project proposal to receive funding. Residents can apply for up to £5,000 and local organisations (VCFS) can apply for up to £20,000.
October - November 2023	Residents vote for their favourite projects.
January 2024 - January 2025	Successful projects are delivered by residents and local organisations with support from Newham Council.
May - June 2025	We celebrate our achievements.

Anyone who lives, works or learns in Newham can take part.

## **PROJECTS FOR 2022-23**

Between 2022 and 2023, each Community Neighbourhood was allocated £100,000 funding for that year to spend on improving the area. Residents had a chance to co-produce local priorities, apply for funding and vote for their favourite projects on Newham Co-create.

In Plaistow, ten projects were voted for between 2022 and 2023.

## **PEOPLE POWERED PLACES**

#### **Safer Streets** - Plaistow **Neighbour**hood Watch

This project will deliver safety training, and run



community engagement events in the Plaistow area. The vision is to create a proactive Neighbourhood Watch scheme.

#### Revamp Beaumont **Road Green**

This green area will be revamped to include the installation



of planters, trees and bulbs, as well as repairing the pathway. It will be delivered by Tunmarsh Lane School.



#### **Little Free Pantry**

"Take what you need, leave what you can." This initiative delivers food parcels to those who can't always access food banks. The little free pantry will provide free, local food to those in need.

#### **Plaistow Eco Hub** (First Avenue Urban Wilderness **Regener**ation)



This project will

enhance an existing green space and will help nurture its biodiversity. It will also provide an indoor and outdoor venue to host different community activities along with food growing and sustainability.

Structures to harvest rainwater

Community events and sports

Arts and crafts workshops for

children led by local artists

A larger composter to encourage

#### Wild **Green E13** Community Garden

New features include:

> A full-size mural

recycling

initiatives



**Plaistow Park water** fountain

Repair water fountain and install new benches.



#### **New City** Green teenagers play

Replace the missing logs and install a basketball hoop and a goal post.



#### **Bridges** Community Memorial Garden

This project will reclaim an unused local

Memorial Church and the Swift Centre on Barking Road) to co-create a memorial garden with the homeless and vulnerably housed people who form the service user community at Bridges Homeless Support.

#### **Swings in Plaistow** Park

Repair the missing swing in Plaistow Park with a twoseater swing.



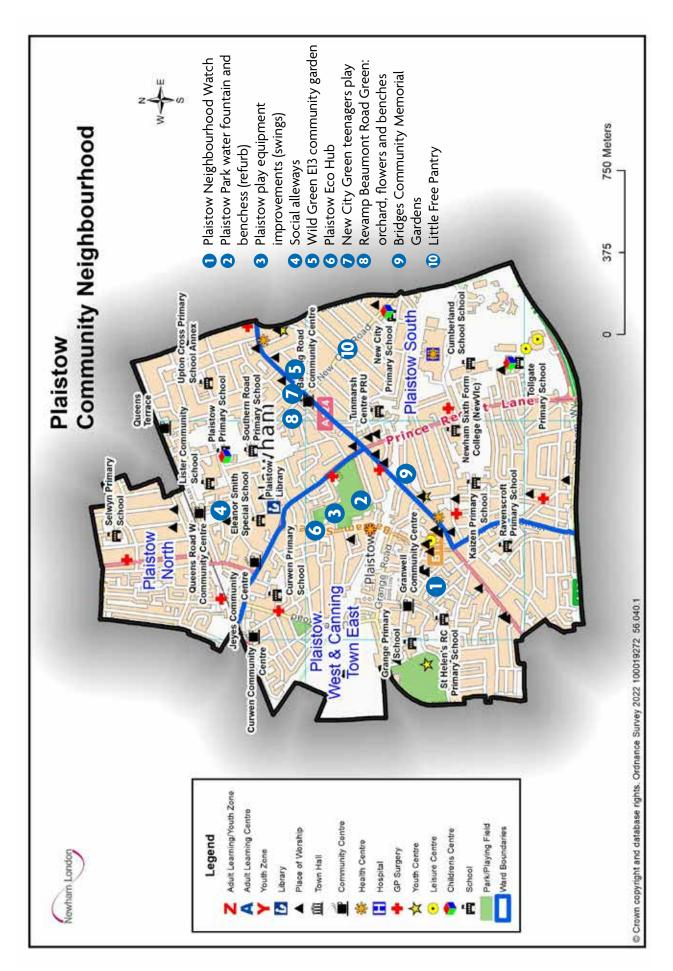
#### Social Alleyways

Add planters and murals to the alleys between Plaistow Park, Dundee Road and Perth Road.



space (between





## LOCAL COUNCILLORS

Councillors are elected by the community to decide how the council should carry out its various activities. They represent public interest as well as individuals living within the ward in which they have been elected to serve a term of office. They have regular contact with the general public through council meetings, telephone calls or surgeries. Surgeries take place regularly and provide an opportunity for any ward resident to talk to their councillor face to face.

## **PLAISTOW NORTH**

Councillor **Zulfiqar Ali** LABOUR Cabinet member for Finance and Resources



Zulfigar.Ali@newham.gov.uk

Councillor Joy Laguda MBE LABOUR



Joy.Laguda@newham.gov.uk

Councillor Daniel Lee-Phakoe LABOUR Scrutiny **Commission Chair** 



🔀 Daniel.Lee-Phakoe@ newham.gov.uk

## **PLAISTOW SOUTH**

Councillor Carleene Lee-Phakoe

LABOUR and **CO-OPERATIVE** Cabinet Member for Housing Needs,



Homelessness and Private Rented Sector 🔀 Carleene.Lee-Phakoe@ newham.gov.uk

Councillor Jane Barbara Lofthouse LABOUR and CO-OPERATIVE

☑ Jane.Lofthouse@newham.gov.uk



Councillor **Neil Wilson** LABOUR and CO-OPERATIVE **Cabinet Member** for Health and Adult Social Care



☑ Neil.Wilson@newham.gov.uk

## **PLAISTOW WEST & CANNING TOWN**

Councillor **Dina Hossain** LABOUR



Dina.Hossain@newham.gov.uk

Councillor **John Morris** LABOUR and **CO-OPERATIVE** 

Deputy Cabinet Member for Highways and Sustainable Transport







Simon.Rush@newham.gov.uk

Correspondence address for Councillors:

LBN. Newham Dockside, Ground Floor East, 1000 Dockside Road, London, E16 2QU.\* \*Please address your correspondence to the Councillor that you are writing to





Syed Haque Community Neighbourhood Area Manager Fathema Rahaman Community Neighbourhood Senior Officer **\$** 020 3373 0859

🛛 CN.Plaistow@newham.gov.uk