WE ARE NEWHAM.



Tell us what you think about changes we want to make to Water Lane Crossing





Easy read booklet November 2023

Who we are and what this booklet is about



We are **Newham Council**, **London**. We want to add a crossing on Water Lane in E15 to make it safer for people to walk, cycle and **wheel** across the street.



Wheel means to use a wheelchair or mobility aids like a walker.



We have some ideas about how to make Water Lane better. We want to know if you like them.



This booklet tells you about the changes we might make and how you can tell us what you think.

Low Traffic Neighbourhoods



To make streets in Newham safer and easier to use we made **Low Traffic Neighbourhoods** in Manbey and Atherton.



A **Low Traffic Neighbourhood** is an area where lots of people live but not many cars and other vehicles are allowed to drive.



A Low Traffic Neighbourhood means

- roads are safer.
- it's better to walk and cycle.
- it's easier for disabled people to use roads and paths.
- there are more trees and plants.
- people are happier.
- there is less noise and pollution.



Pollution is when cars and other vehicles use fuels like petrol and diesel which make the air dirty.

Changes we want to make next



Before we made the Low Traffic Neighbourhoods in Manbey and Atherton we asked people who live and work there to tell us what they thought about our plans.



We thought carefully about what they told us and now we want to make some changes.



We want to add a crossing on Water Lane so everyone can cross the road safely and easily.



The crossing would be between Louise Road and Manbey Grove.



The crossing will include a bike path. A bike path is sometimes called a cycle path and is only for people riding bikes.



The bike path on the crossing will join up the **cycle routes** in the area which lots of people use.



The **cycle route** is a special path only for people using bikes.
Sometimes it's a special lane on a road.



We will add more trees and plants near the new crossing to help to stop **flooding**.



Flooding is when water from rain or rivers damages homes and businesses.

Other changes we will make



To make space for the new crossing we will

Louise Road to Water Lane



 close Louise Road to cars and other vehicles, where it joins Water Lane.

Manbey Grove to Water Lane




 close Manbey Grove to cars and other vehicles, where it joins Water Lane.


Manbey Grove




 make Manbey Grove a two-way street. This means cars and other vehicles will be able to drive both ways on it.



 move 1 parking space on Manbey Grove to a different place on the road so cars can turn around safely.



 move 1 parking space on Louise Road to the other side of the road.



 take away 1 parking space from Louise Road.



 move the bus stop outside Shelter on Water Lane to a different place on the road.



 add 2 new signs to show where the cycle path is.

What we will keep the same

Louise Road from Water Lane



You will still be able to walk or cycle down Louise Road from Water Lane.

Manbey Grove from Water Lane




You will still be able to walk or cycle down Manbey Grove from Water Lane.



Cars and other vehicles will still be able to get to Water Lane by using Keogh Road or Manbey Street.

What we want Water Lane to look like



End of Manbey
Grove closed to cars

New crossing

More trees and plants

How to tell us what you think

November

26

Tell us what you think by 26 November 2023



Send an email to this address

LiveableNeighbourhoods

@newham.gov.uk



Or call this telephone number **020 8430 2000**



Go to our website to find out more www.newham.gov.uk/transport-streets/low-traffic-neighbourhood



After 26 November we will think carefully about what people have told us.

Other formats and languages



Go to our website

www.newham.gov.uk/transportstreets/low-traffic-neighbourhood

to find this information in other formats including



• PDF and plain text.




• audio.



• sign language (BSL).

Thank you for reading this booklet



Thank you to A2i for the words www.a2i.co.uk (reference 37957)

The full version of this booklet is called

Water Lane Crossing
Share your views on street improvements